Public Hearing: YES ⊠ **NO** □ **Department:** Planning & Sustainability

SUBJECT:

COMMISSION DISTRICT(S): Commission District 03 Super District 07

Application of Cameron Grogan c/o BF Austin, LLC to rezone properties from R-75 (Residential Medium Lot-75) zoning district to RSM (Small Lot Residential Mix) zoning district to allow for the development of a new, 62-unit, single-family attached development, at 1491, 1531 and 1555 Austin Drive.

PETITION NO: N8-2024-1109 Z-24-1247190

PROPOSED USE: Single-family attached townhomes.

LOCATION: 1491, 1531, and 1555 Austin Drive, Decatur, Georgia 30032

PARCEL NO.: 15 197 02 011, 15 197 02 010, 15 197 02 033

INFO. CONTACT: John Reid, Sr. Planner

PHONE NUMBER: 404-371-2155

PURPOSE:

Application of Cameron Grogan c/o BF Austin, LLC to rezone properties from R-75 (Residential Medium Lot-75) zoning district to RSM (Small Lot Residential Mix) zoning district to allow for the development of a new, 62-unit, single-family attached development.

RECOMMENDATION:

COMMUNITY COUNCIL: (October 2024) Full cycle deferral.

PLANNING COMMISSION: (November 7, 2024) Two-cycle deferral.

PLANNING STAFF: Two-Cycle Deferral.

STAFF ANALYSIS: The proposed RSM zoning district and townhomes appear to be an appropriate land use and zoning transition from the commercial self-storage and condominiums to the east (across Austin Drive) within the OD, C-1, and MR-2 districts to the single-family detached and institutional (Towers High School) uses to the west within the R-75 district. The intent of the RSM district is to "provide for the creation of residential neighborhoods that allow a mix of single-family attached and detached housing options" (Sec. 2.12.1. RSM Statement of purpose and intent). While the proposed density of 7.8 units per acre is consistent with the maximum densities allowed by the SUB character area, it appears that a lower and more compatible density with the adjacent single-family neighborhoods may be more appropriate. Additionally, a planned mixture of land uses including single-family detached, single-family cottages, townhomes, and open space may be more consistent with the intent of the RSM district and the SUB character area to protect adjacent and nearby single-family residential neighborhoods. Furthermore, the applicant may want to consider a transition in building height from the threestory townhomes proposed along the frontage of Austin Drive to 1.5 to 2- story single-family cottages or open space along the rear property line to provide compatibility with the single-family residential (R-75) uses to the west. Additionally, in consideration of a project redesign, the applicant should clarify if the proposed units will be fee-simple or a condominium form of ownership, if there will be any proposed rental units, and provide clarity as to whether the project complies with the sidewalk, street tree, road width requirements of the Zoning Ordinance. The applicant has requested a deferral to the January 2025 agenda cycle to allow for site plan revisions and additional neighborhood discussions (see attached). However, Staff is recommending a "Two-cycle deferral to

the March 2025 zoning agenda" to allow the applicant ample time to consider redesigning the project to provide more appropriate compatibility with the surrounding area.

PLANNING COMMISSION VOTE: (November 7, 2024) Two-cycle deferral 6-0-0. Vivian Moore moved, Jan Costello seconded for a two-cycle deferral to the March 2025 zoning agenda.

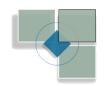
COMMUNITY COUNCIL VOTE/RECOMMENDATION: (October 2024) Full Cycle Deferral 6-1-0 to allow for the District 3 Commissioner to take their place on the Board of Commissioners after the Nov. election.



DeKalb County Department of Planning & Sustainability

178 Sams Street, Suite 3600 Decatur, GA 30030





Planning Commission Hearing Date: November 7, 2024
Board of Commissioners Hearing Date: November 21, 2024

STAFF ANALYSIS

Case No.:	Z-24-1247190	Agenda #: 2024-1109
Location/Address:	1491, 1531, and 1555 Austin Drive in Decatur, Georgia.	Commission District: 3 Super District: 7
Parcel ID:	15-197-02-10, 11, & 33	
Request:	1	Medium Lot District-75) to RSM (Residential ction of a single-family attached development.
Property Owner:	BF Austin LLC	
Applicant/Agent:	Cameron Grogan	
Acreage:	7.8 acres	
Existing Land Use:	Vacant land and vacant single-family structu	ıres
Surrounding	Institutional (Towers High School), Single-l	Family Residential, Commercial (Self Storage
Properties:	Warehouse), and Townhomes.	
Adjacent Zoning:	North: R-75 South: R-75 East: OD, C-1,	MRD West: R-75
Comprehensive Plan	SUB (Suburban) X	Consistent Inconsistent
Proposed Density:	7.8 du/acre	Existing Density: NA
	are Ft.: 62 single-family attached townhome	

STAFF RECOMMENDATION: TWO-CYCLE DEFERRAL

The proposed RSM zoning district and townhomes appear to be an appropriate land use and zoning transition from the commercial self-storage and condominiums to the east (across Austin Drive) within the OD, C-1, and MR-2 districts to the single-family detached and institutional (Towers High School) uses to the west within the R-75 district. The intent of the RSM district is to "provide for the creation of residential neighborhoods that allow a mix of single-family attached and detached housing options" (Sec. 2.12.1. RSM Statement of purpose and intent). While the proposed density of 7.8 units per acre is consistent with the maximum densities allowed by the SUB character area, it appears that a lower and more

compatible density with the adjacent single-family neighborhoods may be more appropriate. Additionally, a planned mixture of land uses including single-family detached, single-family cottages, townhomes, and open space may be more consistent with the intent of the RSM district and the SUB character area to protect adjacent and nearby single-family residential neighborhoods. Furthermore, the applicant may want to consider a transition in building height from the three-story townhomes proposed along the frontage of Austin Drive to 1.5 to 2- story single-family cottages or open space along the rear property line to provide compatibility with the single-family residential (R-75) uses to the west.

Additionally, in consideration of a project redesign, the applicant should clarify if the proposed units will be fee-simple or a condominium form of ownership, if there will be any proposed rental units, and provide clarity as to whether the project complies with the sidewalk, street tree, road width requirements of the Zoning Ordinance. The applicant has requested a deferral to the January 2025 agenda cycle to allow for site plan revisions and additional neighborhood discussions (see attached). However, Staff is recommending a *two-cycle deferral* to allow the applicant ample time to consider redesigning the project to provide more appropriate compatibility with the surrounding area.

Government Services Center 178 Sams Street Decatur, GA 30030 www.dekalbcountyga.gov/planning 404-371-2155 (o); 404-371-4556 (f)

Chief Executive Officer
Michael Thurmond

DEPARTMENT OF PLANNING & SUSTAINABILITY

Interim Director Cedric Hudson

ZONING COMMENTS – OCTOBER 2024

N1. (SLUP-24-1247188) 4293 Hambrick Road: No overlay district in place. No changes to the structure just the functional property use. Roadway classified as Local. No proposed changes or edits to the property frontage.

N2. (**Z-24-1247190**) **1491, 1531 & 1555 Austin Drive:** No overlay district in place. No site distance issues. Proposed improvement along a roadway classified as a collector: Rezoning and property upgrade; Shoulder improvements requirements in Zoning Code 5.4.3, 10-foot multiuse path with pedestrian scale streetlights. Project is on a bus route maintain exiting Marta bus stops.

N3. (Z-24-1247191) 3960 Rockbridge Road: No overlay restrictions. Road classified as Minor Arterial. Regulatory traffic signs posted at 45 MPH. No site distance issues to note. Rezoning and reusage of property would require proper parking lot marking for ingress and egress with plaza directly in front of subject property. Right and Left turning issues should be mitigated with proper Traffic engineering evaluation in reference to placement of parking lot entrance and exit. Would consider placing KIDS AT PLAY (NON regulatory) warning signs in advance of subject property in both directions. Contact Dekalb County Roads and Drainage for signage installation. Project is on along Marta bus route.

N4. (**Z-24-1247192**) **3089 Snapfinger Road:** Roadway classification Major Arterial. Snapfinger Road is SR 155. Regulatory posted speed is 45MPH. Limited sight distance to driveway. MUTCD calls for Vehicular warning signs Section2C.49. Subject parcel driveway has limited sight distance. Advance warning signs should be posted on the shoulder and median for both lanes going east bound. Contact (JLivingston@dot.ga.gov) with GDOT for on state routes.

N5. (**Z-24-1247194**) **2452 La Fortune Drive:** No overlay district. Roadway classification is local road. Shoulder/Frontage improvements requirements in Zoning Code 5.4.3, 10-foot multiuse path with pedestrian scale streetlights.



9/20/2024

To: Ms. LaSondra Hill, Planning

From: Ryan Cira, Environmental Health Director

Cc: Alan Gaines, Deputy DirectorRe: Rezone Application Review

General Comments:

DeKalb County Health Regulations prohibit use of on-site sewage disposal systems for:

- multiple dwellings
- food service establishments
- hotels and motels
- commercial laundries
- funeral homes
- schools
- nursing care facilities
- personal care homes with more than six (6) clients
- child or adult day care facilities with more than six (6) clients
- residential facilities containing food service establishments

If proposal will use on-site sewage disposal, please contact the Land Use Section (404) 508-7900.

Any proposal which will alter wastewater flow to an on-site sewage disposal system, must be reviewed by this office prior to construction.

DeKalb Public Health



This office must approve any proposed food service operation or swimming pool prior to starting construction.

Public health recommends the inclusion of sidewalks to continue a preexisting sidewalk network or begin a new sidewalk network. Sidewalks can provide safe and convenient pedestrian access to a community-oriented facility and access to adjacent facilities and neighborhoods.

For a public transportation route, there shall be a 5ft. sidewalk with a buffer between the sidewalk and the road. There shall be enough space next to sidewalk for bus shelter's concrete pad installation.

Since DeKalb County is classified as a Zone 1 radon county, this office recommends the use of radon resistant construction.

DeKalb Public Health



Rezoning Comments from Division of Environmental Health

N.1-2024-1108

SLUP-24-1247188 / 18 122 03 053

4293 HAMBRICK WAY, STONE MOUNTAIN, GA 30083

Amendment

- PLEASE REVIEW GENERAL COMMENTS
- NO COMMENTS

N.2-2024-1109

Z-24-1247190 / 15 197 02 001, 15 197 02 010, 15 197 02 033

1491, 1531 & 1555 AUSTIN DRIVE, DECATUR, GA 30032

Amendment

- PLEASE REVIEW GENERAL COMMENTS
- SEPTIC INSTALLED ON PROPERTY

N.3-2024-1110

Z-24-1247191 / 18 043 02 009

3960 ROCKBRIDGE ROAD, STONE MOUNTAIN, GA 30083

Amendment

- PLEASE REVIEW GENERAL COMMENTS
- NO SEPTIC INDICATED

N.4-2024-1111

Z-24-1247192 / 15 096 03 009

3089 SNAPFINGER ROAD, DECATUR, GA 30034

Amendment

- PLEASE REVIEW GENERAL COMMENTS
- NO SEPTIC INDICATED

DeKalb Public Health

445 Winn Way – Box 987 Decatur, GA 30031 404.508.7900 • www.dekalbhealth.net

DeKalb County School District Development Review Comments

Submitted to: Dekalb County **Case #**: Z-24-1247190

Parcel #: 1519702011 1519702010 1519702033

Analysis Date:

9/17/2024

Name of Development: 1491 Austin Drive, Decatur 30032

Location: 1491,1531&1555 Austin Drive, Decatur 30032

Description: Rezoning request to allow for development of a 62 single-family homes.

Impact of Development: When fully constructed, this development would be expected to generate 9 students: 1 at

Peachcrest Elementary School, 1 at Bethune Middle School, 0 at Towers High School, 6 at other DCSD schools, and 1 at private school. All three neighborhood schools have capacity for additional

students.

Current Condition of Schools	Peachcrest Elementary School	Bethune Middle School	Towers High School	Other DCSD Schools	Private Schools	Total
Capacity	984	1,290	1,302			
Portables	0	Ô	Ô			
Enrollment (Oct. 2023)	650	665	769			
Seats Available	334	625	533			
Utilization (%)	66.1%	51.6%	59.1%			
New students from development	1	1	0	6	1	9
New Enrollment	651	666	769]		
New Seats Available	333	624	533			
New Utilization	66.2%	51.6%	59.1%			

		Attend	Attend other		
		Home	DCSD	Private	
Yield Rates		School	School	School	Total
Elementary		0.0167	0.0682	0.0127	0.0977
Middle		0.0099	0.0122	0.0000	0.0221
High		0.0027	0.0202	0.0040	0.0269
Total		0.0294	0.1006	0.0167	0.1467
Student Calculations					
Proposed Units	62	2			
Unit Type	TH	4			
Cluster	Towers Hig	gh School			
		Attend	Attend other		
		Home	DCSD	Private	
Units x Yield		School	School	School	Total
Elementary		1.04	4.23	0.79	6.06
Middle		0.62	0.76	0.00	1.38
High		0.17	1.25	0.25	1.67
Total		1.83	6.24	1.04	9.11
		Attend	Attend other		
		Home	DCSD	Private	
Anticipated Stud	ents	School	School	School	Total
Peachcrest Elementai	y School	1	4	1	6
Bethune Middle Se	chool	1	1	0	2
Towers High Sch	nool	0	1	0	1
Total		2	6	1	9





DEKALB COUNTY GOVERNMENT PLANNING DEPARTMENT DISTRIBUTION FORM

The following areas below may warrant comments from the Development Division. Please respond accordingly as the issues relate to the proposed request and the site plan enclosed as it relates to Chapter 14. You may address applicable disciplines.

1109 Z-24-1247190 1491 1531 1555 Austin Drive Recommendation: Denial.

DEVELOPMENT ANALYSIS:

• Transportation/Access/Row

Consult the DeKalb County Transportation Department prior to land development permit. Verify widths from the centerline of the roadways to the property line for possible right-of-way dedication. Improvements within the right-of-way may be required as a condition for land development application review approval. Safe pedestrian and vehicular circulation are required compliant with DeKalb street standards. Paved off-street parking is required. Functional sidewalks, unobstructed by vehicles in driveways, are not clear in the site plan.

Storm Water Management

Compliance with the Georgia Stormwater Management Manual, DeKalb County Code of Ordinances 14-40 for Stormwater Management and Water Quality Control is required as a condition of land development permit approval. Show how runoff reduction and water quality treatment will be provided. There is a ridgeline through the development with drainage to both Snapfinger Creek as well as Cobbs Creek. Stormwater management under the private roadway is not recommended as system failures may restrict access to residences.

• Flood Hazard Area/Wetlands

The presence of FEMA Flood Hazard Area was not indicated in the County G.I.S. mapping records for the site; and should be noted in the plans at the time of any land development permit application.

• Landscaping/Tree Preservation

Landscaping and tree preservation plans for any building, or parking lot must comply with DeKalb County Code of Ordinances 14-39 and are subject to approval from the County Arborist.

Tributary Buffer

State water buffer was not reflected in the G.I.S. records for the site and is noted in the plan.

Typical state waters buffer requires a 75' undisturbed stream buffer and land development within the undisturbed creek buffer is prohibited without a variance per DeKalb County Code of Ordinances 14-44.1.

Fire Safety

<u>Plans for land development permit must comply with Chapter 12 DeKalb County Code for fire</u> protection and prevention.



DEKALB COUNTY GOVERNMENT PLANNING DEPARTMENT DISTRIBUTION FORM

NOTE: PLEASE RETURN ALL COMMENTS VIA EMAIL TO EXPEDITE THE PROCESS TO JOHN REID jreid@dekalbcountyga.gov AND/OR LASONDRA HILL lahill@dekalbcountyga.gov

REZONE COMMENTS FORM:

PUBLIC WORKS ROAD AND DRAINAGE

Case No.:	Parcel I.D. #:
Address:	
Drainage Basin:	
Upstream Drainage Area:	
Percent of Property in 100-Year Floodplain:	
	ation) under existing zoning:
COMMENTS:	
Signa	nture: Akin A. Akinsola



DEKALB COUNTY GOVERNMENT PLANNING DEPARTMENT DISTRIBUTION FORM

NOTE: PLEASE RETURN ALL COMMENTS VIA EMAIL TO EXPEDITE THE PROCESS TO JOHN REID <u>ireid@dekalbcountyga.gov</u> AND/OR LASONDRA HILL <u>lahill@dekalbcountyga.gov</u>

Comments form: PUBLIC WORKS TRAFFIC ENGINEERING Case No.: Z-24-1247190 Parcel I.D. #s: 5-197 Address: 1491, 1531 + 1555 Austin Dave Vecatur, Bengia 30032	0 e-01 0e-010 0e-033
Adjacent Roadway (s):	
(classification) (classification)	
Capacity (TPD) Latest Count (TPD) Hourly Capacity (VPH) Peak Hour. Volume (VPH) Existing number of traffic lanes Existing right of way width Proposed number of traffic lanes Proposed right of way width	
Please provide additional information relating to the following statement. According to studies conducted by the Institute of Traffic Engineers (ITE) 6/7th Edition (whichever is applicable), average of fifteen (15) vehicle trip end (VTE) per 1, 000 square feet of floor area, with an eight (8%) percent peak hou above formula, the square foot place of worship building would generate vehicle trip end peak hour vehicle trip ends.	ir factor. Based on the
Single Family residence, on the other hand, would generate ten (10) VTE's per day per dwelling unit, with a ten (10 factor. Based on the above referenced formula, the (Single Family Residential) District designation which units per acres, and the given fact that the project site is approximately acres in land area, dai peak hour vehicle trip end would be generated with residential development of the parcel. COMPTENTS: Via not See any take Constant C	allows a maximum of ly vehicle trip end, and
Signature: Junity Le	red



DEKALB COUNTY GOVERNMENT PLANNING DEPARTMENT DISTRIBUTION FORM

NOTE: PLEASE RETURN ALL COMMENTS VIA EMAIL TO EXPEDITE THE PROCESS TO JOHN REID <u>jreid@dekalbcountyga.gov</u> AND/OR LASONDRA HILL <u>lahill@dekalbcountyga.gov</u>

COMMENTS FORM: PUBLIC WORKS WATER AND SEWER

Case No.:	Parcel I.D. #:	
Address:		
WATER:		
Size of existing water main:		(adequate/inadequate)
Distance from property to nearest main:	Size of lin	e required, if inadequate:
SEWER:		
Outfall Servicing Project:		
Is sewer adjacent to property: Yes	No If no, distance to nearest line:	:
Water Treatment Facility:	adequate inadequ	uate
Sewage Capacity:	(MGPD) Current Flow:	(MGPD)
COMMENTS:		

Signature:



Rezoning Application to Amend the Official Zoning Map of DeKalb County, Georgia

Date Received:	Application No:
Applicant Name: Cameron Grog	an
	williamsbrothersdev.com
Applicant Daytime Phone:	Fax:
Owner Name: BF AUSTIN LLC	
If more t	than one owner, attach list of owners.
Owner Mailing Address: 931 PONCE	DE LEON AVE ATLANTA GA 30306
Owner Daytime Phone:	
Address of Subject Property: 1491, 153	31, 1555 AUSTIN DRIVE, DECATUR, GA 30032
Parcel ID#: PIDs 15 197 02 01	11, 15 197 02 033 and 15 197 02 010
Acreage: <u>7.861</u>	Commission District: Dist. 3, Super Dist 7
Present Zoning District(s): R-75	
Proposed Zoning District: RSM	
Present Land Use Designation: Subur	ban
Proposed Land Use Designation (if application	_{able):} Suburban

11/01/2018 MMA





Director

Andrew A. Baker, AICP

PRE-APPLICATION FORM REZONE, SPECIAL LAND USE PERMIT, MODIFICATION, AND LAND USE

(Required prior to filing application: signed copy of this form must be submitted at filing)

Tax Parcel ID: _15 197 02 011 _ Comm. District(s): 3 & 7 Acreage: 6 acres Existing Use: Vacant Structures Proposed Use: Single- Family attached townhomes Supplemental Regs: DRI: _NA Rezoning: Yes _ X No _ Existing Zoning: R-75 Proposed Zoning: RSM Land Use Plan Amendment: Yes No _X_ Existing Land Use: _SUB Proposed Land Use: _NA- SUB Consistent Inconsistent Special Land Use Permit: Yes No _X Major Modification: NA Existing Case Number(s): N Condition(s) to be modified: WHAT TO KNOW BEFORE YOU FILE YOUR APPLICATION Pre-submittal Community Meeting: X Review Calendar Dates: PC: 11/07/24** BOC: BOC: Letter of Intent: X Impact Analysis: X Owner Authorization(s): Campaign Disclosure: X Zoning Conditions: X Community Council Meeting: Campaign Disclosure: X Zoning Conditions: X Community Council Meeting: Campaign Disclosure: X Zoning Conditions: X Community Council Meeting: X	Applicant Name: Cameron Grogan _ Property address 1491 Austin Drive	
Supplemental Regs: DRI:NA Rezoning: YesX No Existing Zoning: R-75 Proposed Zoning: RSM Land Use Plan Amendment: Yes No _X Existing Land Use:SUB Proposed Land Use:NA- SUB Consistent Inconsistent Special Land Use Permit: Yes No _X Major Modification: NA Existing Case Number(s):N Condition(s) to be modified: WHAT TO KNOW BEFORE YOU FILE YOUR APPLICATION Pre-submittal Community Meeting:X Review Calendar Dates: PC: 11/07/24** BOC:17/21/24** Letter of Intent:X Impact Analysis:X Owner Authorization(s):	Tax Parcel ID: _15 197 02 011 _ Comm. District(s): 3 & 7Acreage: 6 acres	
Rezoning: Yes _ X No Existing Zoning: R-75 Proposed Zoning: RSM Land Use Plan Amendment: Yes No _X _ Existing Land Use: _ SUB Proposed Land Use: _NA- SUB Consistent Inconsistent Special Land Use Permit: Yes No _X Major Modification: NA Existing Case Number(s): N Condition(s) to be modified: WHAT TO KNOW BEFORE YOU FILE YOUR APPLICATION Pre-submittal Community Meeting: X Review Calendar Dates: PC: 11/07/24** BOC: 11/21/24** Letter of Intent: _ X Impact Analysis: X Owner Authorization(s):	Existing Use: Vacant Structures Proposed Use: Single- Family attached townhomes	
Existing Zoning: R-75 Proposed Zoning: RSM Land Use Plan Amendment: Yes No _X _ Existing Land Use:SUB Proposed Land Use: _NA- SUB Consistent Inconsistent Special Land Use Permit: YesNo _X Major Modification: NA Existing Case Number(s):N Condition(s) to be modified: WHAT TO KNOW BEFORE YOU FILE YOUR APPLICATION Pre-submittal Community Meeting:X Review Calendar Dates: PC: 11/07/24** BOC: 11/21/24** Letter of Intent:X Impact Analysis:X Owner Authorization(s):	Supplemental Regs: DRI:NA	
Land Use Plan Amendment: YesNo _X _ Existing Land Use:SUBProposed Land Use: _NA- SUB Consistent Inconsistent Special Land Use Permit: YesNo _X Major Modification: NA Existing Case Number(s):N Condition(s) to be modified: WHAT TO KNOW BEFORE YOU FILE YOUR APPLICATION Pre-submittal Community Meeting:X Review Calendar Dates: PC: 11/07/24** BOC:1/21/24** Letter of Intent:X Impact Analysis:X Owner Authorization(s):	Rezoning: YesXNo	
Land Use Plan Amendment: Yes No _X_ Existing Land Use:SUBProposed Land Use: _NA- SUB Consistent Inconsistent Special Land Use Permit: Yes No _X Major Modification: NA Existing Case Number(s): N Condition(s) to be modified: WHAT TO KNOW BEFORE YOU FILE YOUR APPLICATION Pre-submittal Community Meeting:X Review Calendar Dates: PC: 11/07/24** BOC:11/21/24** Letter of Intent:X Impact Analysis:X Owner Authorization(s):		
Consistent Inconsistent Special Land Use Permit: Yes No _ X Major Modification: NA Existing Case Number(s): N Condition(s) to be modified: WHAT TO KNOW BEFORE YOU FILE YOUR APPLICATION Pre-submittal Community Meeting: X Review Calendar Dates: PC: 11/07/24** BOC: BOC: Letter of Intent: X Impact Analysis: X Owner Authorization(s):		
Special Land Use Permit: YesNo_X	Existing Land Use:SUBProposed Land Use: _NA- SUB	
Major Modification: NA Existing Case Number(s):N Condition(s) to be modified: WHAT TO KNOW BEFORE YOU FILE YOUR APPLICATION Pre-submittal Community Meeting:X Review Calendar Dates: PC: 11/07/24** BOC:11/21/24** Letter of Intent:X Impact Analysis:X Owner Authorization(s):	Consistent Inconsistent	
Condition(s) to be modified: WHAT TO KNOW BEFORE YOU FILE YOUR APPLICATION Pre-submittal Community Meeting:X Review Calendar Dates: PC: 11/07/24** BOC:11/21/24** Letter of Intent:X Impact Analysis:X Owner Authorization(s):		
WHAT TO KNOW BEFORE YOU FILE YOUR APPLICATION Pre-submittal Community Meeting:X Review Calendar Dates: PC: 11/07/24** BOC:11/21/24** Letter of Intent:X Impact Analysis:X Owner Authorization(s):	Existing Case Number(s):N	
Pre-submittal Community Meeting:X Review Calendar Dates: PC: 11/07/24** BOC:11/21/24** Letter of Intent:X Impact Analysis:X Owner Authorization(s):	Condition(s) to be modified:	
Pre-submittal Community Meeting:X Review Calendar Dates: PC: 11/07/24** BOC:11/21/24** Letter of Intent:X Impact Analysis:X Owner Authorization(s):		
Pre-submittal Community Meeting:X Review Calendar Dates: PC: 11/07/24** BOC:11/21/24** Letter of Intent:X Impact Analysis:X Owner Authorization(s):		
Pre-submittal Community Meeting:X Review Calendar Dates: PC: 11/07/24** BOC:11/21/24** Letter of Intent:X Impact Analysis:X Owner Authorization(s):		
Pre-submittal Community Meeting:X Review Calendar Dates: PC: 11/07/24** BOC:11/21/24** Letter of Intent:X Impact Analysis:X Owner Authorization(s):		
_11/21/24** Letter of Intent:XImpact Analysis:X Owner Authorization(s):	WHAT TO KNOW BEFORE YOU FILE YOUR APPLICATION	
		BOC:

j:\2023\2329400b\zoning\1. pre app\1491 austin drive completed pre-app form.docx



10/09/24* Public Notice, Signs: _X	Tree Sur	rvey, Conservat	ion:X	Land
Disturbance Permit (LDP): Sketch	Plat: E	Bldg. Permits: _	_X F	Fire Inspection:
X Business License:X Sta	te License:	Lighting P	lan:	Tent Permit:
Submittal Format: NO STAPLES, N	O BINDERS PLEA	SE		
*Deadline for hosting pre-community mee would be 08/19/24	ting with 15 days no	otice for Noven	nber 2024 a	genda cycle
**Filing Deadline for application is 08/26/2/application through portal, and confirm w				
Review of Site P	lan—NO SITE PL <i>A</i>	AN SUBMITTI	E D	
Density:X Density Bonuses:	X Mix of Use	es: X (Open Space:	
Enhanced Open Space: Setbacks:				
Lot Size:X Frontage:X				
Buffers: X Parking Lot Landscaping				
Screening:X Street	scapes:XS	idewalks: _X	Fencing/	Walls:Bldg.
Height:X Bldg. Orientation:X I	Bldg. Separation: _X	Bldg. Ma	terials: _X_	Roofs:
Fenestration:X Façade Design:	Garages:	Pedestrian Pla	n: F	Perimeter
Landscape Strip:				
Possible Variances: _ NA no site plan provid	ed for pre-app meeting	ng.		
Comments: _				
Applicant indicated community meeting with	15 days notice was I	held Monday A	ugust 19 th .	Show how
proposed RSM rezoning is compatible with s	urrounding area inclu	uding single-fai	nily area to	north, south, and
west. Show how proposed zoning is consiste	nt with the Suburban	Character Are	a of the 2050	0 Comprehensive
Plan. Show compliance with RSM zoning re	quirements including	g but not limited	l to undistur	bed transitional
buffer requirements, building materials, mini	mum building setbac	ks, maximum b	ouilding heig	tht, minimum lot
area, minimum unit size, minimum parking r	equirements, sidewal	k and street tree	e requireme	nts, etc.
Maximum density cannot exceed SUB charac	eter area of 8 units pe	er acre. Any de	nsity above	4 units per acre
must provide and document density bonuses	as outlined in Article	2, Section 2.12	2.5.C (Densi	ty bonus
eligibility and Percent) of the Zoning Ordina	ace.			





This only a <u>preliminary</u> review and is not a complete list of zoning requirements, a final and complete review and official Planning Department recommendation will be done upon official submission of a rezoning or rezoning including a concept plan. If the application were to be approved, the applicant would have to submit and obtain approval of a sketch plat creating the various fee-simple lots, and then submit for land disturbance permits and building permits.

Planner:Jo	hn ReidD	Date_08/20/24		
	Filing Fees			
REZONING:	RE, RLG, R-100, R-85, R-75, R-60, MHP, RSM, MR-1	\$500.00		
	RNC, MR-2, HR-1, HR-2, HR-3, MU-1, MU-2, MU-3, MU-4, MU-5	\$750.00		
	OI, OD, OIT, NS, C1, C2, M, M2	\$750.00		
LAND USE M	AP AMENDMENT	\$500.00		
SPECIAL LAN	ND USE PERMIT	\$400.00		

Dear Property Owner:

You are invited to join a **VIRTUAL NEIGHBORHOOD MEETING on Microsoft Teams,** on Monday, August 19, 2024, from 6:00PM-7:00PM to discuss a request by BF AUSTIN, LLC to rezone approximately 7.9 acres of land located 1491, 1531 and 1555 Austin Drive, Decatur, Georgia 30032 from R-75 to RSM to accommodate the development of 62 townhomes. Each townhome unit is proposed to have a minimum heated floor area of 1,200 square feet and a maximum height of 45 feet.

There are multiple ways for you to join the meeting, including via your computer, tablet, or cell phone, with or without video. If you are unable to attend the meeting due to a conflict with your schedule, but would like to learn about the project, please contact Denise Hayley at 404.446.9819, or email her at dhayley@cglawfirm.com and she will send you a summary of the meeting.

YOU ARE INVITED TO A MICROSOFT TEAMS MEETING

Monday, August 19, 2024, at 6:00 PM EASTERN TIME

Microsoft Teams

Join the meeting now

Meeting ID: 264 665 273 042

Passcode: R36ZWV

Dial in by phone

+1 872-240-1286,,884217591# United States, Chicago

Find a local number

Phone conference ID: 884 217 591#

Register in advance for this meeting:

https://events.teams.microsoft.com/event/e7980e87-9dec-443c-98b1-69b8c4bdfaf9@5dad1b2a-9cfc-4766-aa06-bd57056efcb6

If you have any questions regarding the meeting, please contact Denise Hayley at dhayley@cglawfirm.com or 404.446.9819.

```
Meeting title "VIRTUAL NEIGHBORHOOD MEETING to discuss application to rezone 1491, 1531 and 1555 Austin Drive, Decatur, GA"
    Registration page views 13
Registered participants 9
      Canceled registrations 0
      Attended participants 41
                                                 "8/19/24, 5:11:54 PM"
"8/19/24, 7:33:51 PM"
tion 2h 21m 56s
      Start time
     End time
     Meeting duration
    Average attendance time 56m
      2. Participants
                             First Join
                                                                                                                                                                                                     Email Participant ID (UPN) Role Registration First Name Registration Last
                                                                          Last Leave
                                                                                                                        In-Meeting Duration
      Name Registration Email
                                                                                                  Registration Time
                                                                                                                                                                          Registration Status
     Maiysha Rashad "8/19/24, 5:19:50 PM" "8/19/24, 7:24:33 PM" 1h 28m 40s
                                                                                                                                                                                                                                                                              mrashad@cglawfirm.com mrashad@cglawfirm.com
     Organizer
     Denise Hayley "8/19/24, 5:56:08 PM" "8/19/24, 7:24:51 PM" 1h 28m 42s
                                                                                                                                                                                                                                                                           dhayley@cglawfirm.com dhayley@cglawfirm.com

        Organizer
        Hakim Hilliard (%19/24, 6:05:27 PM" "8/19/24, 5:20:21 PM" "18/19/24, 5:20:21 PM" "18/19/24, 5:36:15 PM" "8/19/24, 5:36:15 PM" "8/19/24, 5:36:15 PM" "18/19/24, 5:36:16 PM" "18/19/2
     Organizer
      Hakim Hilliard "8/19/24, 6:05:27 PM" "8/19/24, 7:24:34 PM" 1h 19m 6s
                                                                                                                                                                                                                                                                      hhilliard@cglawfirm.com hhilliard@cglawfirm.com
      Organizer
                                                                                                                                                                                                                                                                                                                                                                                     Wynette Smith
                                                                                                                                                                                                                                                                                                                                                                                     Wynette Smith
                                                                                                                                                                                                                                                                                                                                                                                                                                  Attendee
                                                                                                                                    LaDena Bolton ladena.bolton@yahoo.com "8/19/24, 10:35:25 AM" Registered Cynthia Edwards cynthiawedwards53@hotmail.com "8/19/24, 5:25:44 PM" Registered
 3. In-Meeting Activities
Name Join Time Leave Time Duration Email Role
Maiysha Rashad "8/19/24, 5:19:50 PM" "8/19/24, 5:22:00 PM" 2m 10s mrashad@cglawfirm
Maiysha Rashad "8/19/24, 5:58:03 PM" "8/19/24, 7:24:33 PM" 1h 26m 30s mrashad@cglawfirm
Maiysha Rashad "8/19/24, 5:55:08 PM" "8/19/24, 7:24:51 PM" 1h 28m 42s dhayley@cgla
Hakim Hilliard "8/19/24, 6:05:27 PM" "8/19/24, 7:24:31 PM" 1h 19m 6s hillilard@cglaw
Hakim Hillilard (Unverified) "8/19/24, 5:20:21 PM" "8/19/24, 5:22:01 PM" 1m 40s Pl
+14044324057 (Unverified) "8/19/24, 5:36:15 PM" "8/19/24, 6:51:51 PM" 1h 12m 1s A
Wynette (Unverified) "8/19/24, 5:39:53 PM" "8/19/24, 6:51:51 PM" 1h 12m 1s A
Wynette (Unverified) "8/19/24, 5:44:11 PM" "8/19/24, 6:51:51 PM" 1h 7m 40s A
+14047913864 (Unverified) "8/19/24, 5:55:47 PM" "8/19/24, 6:51:51 PM" 1h 7m 40s A
+14049340509 (Unverified) "8/19/24, 5:55:47 PM" "8/19/24, 7:24:47 PM" 1h 29m Attende
+14049340509 (Unverified) "8/19/24, 5:58:52 PM" "8/19/24, 7:24:55 PM" 1h 26m 31s
Hakim Hilliard (Unverified) "8/19/24, 5:58:59:09 PM" "8/19/24, 7:13:02 PM" 1h 13m 52s
Amanda (Unverified) "8/19/24, 5:59:10 PM" "8/19/24, 6:47:27 PM" 48m 17s Attende
Annika Zapf "8/19/24, 6:00:12 PM" "8/19/24, 7:24:31 PM" 33m 59s Attende
Annika Zapf "8/19/24, 6:00:12 PM" "8/19/24, 6:04:42 PM" 5m 28s
Annika Zapf "8/19/24, 6:00:12 PM" "8/19/24, 7:24:31 PM" 33m 59s Attende
Annika Zapf "8/19/24, 6:00:12 PM" "8/19/24, 7:24:31 PM" 33m 59s Attende
Annika Zapf "8/19/24, 6:00:12 PM" "8/19/24, 7:24:31 PM" 1h 24m 45s
+14047357085 (Unverified) "8/19/24, 6:05:12 PM" "8/19/24, 7:24:35 PM" 1h 19m 43s
-1iffany (Unverified) "8/19/24, 6:05:12 PM" "8/19/24, 7:24:35 PM" 1h 24m 55
+14048579257 (Unverified) "8/19/24, 6:03:06 PM" "8/19/24, 6:04:12 PM" 1h 24m 45
+14048579257 (Unverified) "8/19/24, 6:03:06 PM" "8/19/24, 6:04:12 PM" 1m 6s
+14043048729 (Unverified) "8/19/24, 6:03:14 PM" "8/19/24, 6:04:12 PM" 1m 6s
+16785223090 (Unverified) "8/19/24, 6:03:14 PM" "8/19/24, 6:04:12 PM" 1m 6s
+16785223090 (Unverified) "8/19/24, 6:03:14 PM" "8/19/24, 6:04:12 PM" 1m 6s
     In-Meeting Activities
                                                                                                                                                                                                                           2m 10s mrashad@cglawfirm.com Organizer
                                                                                                                                                                                                                                                                             mrashad@cglawfirm.com Organizer
                                                                                                                                                                                                                                                                           dhayley@cglawfirm.com Organizer
                                                                                                                                                                                                                                                                       hhilliard@cglawfirm.com Organizer
                                                                                                                                                                                                                                                                                                                   Presenter
                                                                                                                                                                                                                                                                                                                                                  Attendee
                                                                                                                                                                                                                                                                                                                   Attendee
                                                                                                                                                                                                                                                                                                                   Attendee
                                                                                                                                                                                                                                                                                                                                                   Attendee
                                                                                                                                                                                                                                                                                              Attendee
                                                                                                                                                                                                                                                                                                                                                  Attendee
                                                                                                                                                                                                                                                                                                                                                  Attendee
                                                                                                                                                                                                                                                                                                 Attendee
                                                                                                                                                                                                                                                                                                 Attendee
                                                                                                                                                                                                                                                                                            Attendee
                                                                                                                                                                                                                                                                                           Attendee
                                                                                                                                                                                                                                                                                                                                                    Attendee
                                                                                                                                                                                                                                                                                                                           Attendee
                                                                                                                                                                                                                                                                                                                                                  Attendee
                                                                                                                                                                                                                                                                                                               Attendee
                                                                                                                                                                                                                                                                                                                                                  Attendee
                                                                                                                                                                                                                                                                                                                         Attendee
                                                                                                               "8/19/24, 6:03:14 PM" "8/19/24, 6:12:37 PM"
        +16785223090 (Unverified)
                                                                                                                                                                                                                                                                           9m 22s
                                                                                                                                                                                                                                                                                                                           Attendee
```

1. Summary

Lavell (Unverified) "8/19/24, 6:04:02 PM" "8/19/24, 6:08:45 PM" 4m 42s Attendee
Ali Nuckles "8/19/24, 6:05:18 PM" "8/19/24, 7:06:49 PM" 1h 1m 31s anuckles1@gsu.edu Attendee
Hakim Hilliard (Unverified) "8/19/24, 6:05:18 PM" "8/19/24, 6:05:49 PM"30s Attendee
Tonia (Unverified) "8/19/24, 6:05:19 PM""8/19/24, 7:24:40 PM"1h 19m 21s Attendee
+14044063402 (Unverified) "8/19/24, 6:05:44 PM"*8/19/24, 7:24:28 PM"1h 18m 43s Attendee
Michael (Unverified) "8/19/24, 6:06:17 PM"*8/19/24, 7:24:33 PM*1h 18m 15s Attendee
Lavell Lewis "6/19/24, 6:08:32 PM"*8/19/24, 6:08:29 PM"5 lavell.lewis@dekalbalphas.org
Lavell Lewis "8/19/24, 6:08:32 PM"*8/19/24, 6:59:46 PM*51m 13s Attendee
Lavell Lewis "8/19/24, 7:01:34 PM"*8/19/24, 6:59:46 PM*23m 2s Attendee
Lavell Lewis "8/19/24, 7:01:34 PM"*8/19/24, 6:08:50 PM"*8/19/24, 6:19:18 PM*10m 28s Attendee
+140493333235 (Unverified) "8/19/24, 6:10:15 PM**8/19/24, 7:24:31 PM*1h 14m 32s Attendee
+147702358140 (Unverified) "8/19/24, 6:10:15 PM**8/19/24, 7:24:31 PM*1h 14m 15s Presenter
+17702358140 (Unverified) "8/19/24, 6:11:24 PM**8/19/24, 6:27:13 PM*1h 13m 18s Attendee
ANTHONY WILSON "8/19/24, 6:14:02 PM**8/19/24, 6:55:11 PM*4m 8s Attendee
ANTHONY WILSON "8/19/24, 6:14:02 PM**8/19/24, 6:55:11 PM*37m 34s Attendee
+16788422401 (Unverified) "8/19/24, 6:16:37 PM**8/19/24, 6:57:11 PM*40m 33s Attendee
+16786132589 (Unverified) "8/19/24, 6:16:37 PM**8/19/24, 6:57:11 PM*40m 33s Attendee
+14042747216 (Unverified) "8/19/24, 6:18:56 PM**8/19/24, 6:57:11 PM*40m 33s Attendee
ANTHONY WILSON "8/19/24, 6:18:56 PM**8/19/24, 6:57:11 PM*40m 33s Attendee
+14042747216 (Unverified) "8/19/24, 6:18:56 PM**8/19/24, 6:57:11 PM*40m 33s Attendee
+14042747216 (Unverified) "8/19/24, 6:18:56 PM**8/19/24, 6:57:11 PM*40m 33s Attendee
ANTHONY WILSON "8/19/24, 6:18:56 PM**8/19/24, 6:57:11 PM*40m 33s Attendee
-14042747216 (Unverified) "8/19/24, 6:18:56 PM**8/19/24, 6:57:11 PM*40m 33s Attendee
-14042747216 (Unverified) "8/19/24, 6:18:56 PM**8/19/24, 6:57:11 PM*40m 33s Attendee
-14042747216 (Unverified) "8/19/24, 6:18:56 PM**8/19/24, 6



DISCLOSURE OF CAMPAIGN CONTRIBUTION

In accordance with the Conflict of Interest in Zoning be answered.	g Act, OCGA Chapter 36-67A, the following questions must
Have you, the applicant, made \$250.00 or more in c two years immediately preceding the filling of this a	ampaign contribution to a local government official within pplication?
Yes *	
If the answer is yes, you must file a disclosure report	with the governing authority of DeKalb County showing:
 The name and official position of the local governade. 	ernment official to whom the campaign contribution was
The dollar amount and description of each camp preceding the filing of this application and the da	paign contribution made during the two years immediately ate of each such contribution.
•	the application is first filed and must be submitted of DeKalb County, 1300 Commerce Drive, Decatur,
	Digitally signed by CAMERON GROGAN
Notary	Signature of Applicant /Date
	Check one: OwnerAgent
Expiration Date/ Seal	
*Notary seal not needed if answer is "no".	

AUTHORIZATION

The property owner should complete this form or a similar signed and notarized form if the individual who will file the application with the County is not the property owner.

Date: 8/20/2024	
TO WHOM IT MAY CONCERN:	
(I) (WE) BFG Austin, LLC	
	of owner(s)
being (owner) (owners) of the subject property des	scribed below or attached hereby delegate
Cameron Grogan, CMWB Co	ompany, LLC
to file an application on (my) (our) behalf.	Peter Fellman memoca
Notary Public EXP. O. C.	Owner BF PUSTAN, LLC
Notary Public	Owner
Notary Public /	Owner
Notary Public	Owner



DISCLOSURE OF CAMPAIGN CONTRIBUTION

	DISCESSIONE OF GAMMA		
n accordance with the Conflict of Interest in Zoning Act, OCGA Chapter 36-67A, the following questions <u>must</u> be answered.			
Have you, the applicant, made \$250.00 or more in campaign contribution to a local government official within two years immediately preceding the filling of this application?			
Yes	No <u>X</u> *		
If the answer is yes, you must file a disclosure report with the governing authority of DeKalb County showing:			
	The name and official position of the local govern made.	ment official to whom the campaign contribution was	
2.	. The dollar amount and description of each campaign contribution made during the two years immediately preceding the filing of this application and the date of each such contribution.		
t	The disclosure must be filed within 10 days after the application is first filed and must be submitted to the C.E.O. and to the Board of Commissioners of DeKalb County, 1300 Commerce Drive, Decatur, GA 30030.		
		BF POSTIN LLC Signature of Applicant /Date	
-	Notary	Signature of Applicant /Date	
		Check one: OwnerXAgent	
Ī	Expiration Date/ Seal		
,	*Notary seal not needed if answer is "no".		



8/26/2024

Re: Letter of Intent – RSM Rezoning

1491, 1531, 1555 AUSTIN DRIVE PEC+ Project No. 23294.00B

Dear Community Development Officials,

This application seeks to rezone the approximately 7.861-acre site known as Austin Drive (the "Subject Property," PIDs 15 197 02 011, 15 197 02 033 and 15 197 02 010) from R-75 to RSM. The change would allow for the development of a new, 62-unit, single-family attached development.

Site, Site History and Proposal

The Subject Property is located at the northwest intersection of Austin Drive and Towers Way in central DeKalb County. The near the intersection of Covington Highway and 285, and is located adjacent to Towers High School. The site is made up of three parcels that total approximately 7.861-acres.

The proposed project would include 32 rear-entry townhomes and 30 front-entry townhomes, all with a minimum width of 24 feet. The minimum unit size would be 1,200 heated square feet, and the maximum height of the units would be 3 stories or 45 feet. Twenty-seven percent of the site (2.2 acres) would consist of open space, including 1.7 acres of enhanced open space. The development would have 186 parking spaces, including 16 spaces for guests.

The base density permitted in the RSM district is 4 units per acre. This site design would seek an additional 4 units per acre to achieve a total permitted density of 8 units per acre. The proposed 62-unit subdivision has a gross site density of 7.8 units per acre. The proposed density bonuses include:

- Amenity proximity (for 20% of base additional density)
- Public improvement a bus shelter (for 20% of base additional density)
- Public improvement public art (for 20% of base additional density)
- Additional enhanced open space—20% beyond required including a pocket park, community green, and a landscaped stormwater pond that will serve as an amenity (for 50% of base additional density)

Rationale for Request

This area is part of the "suburban" character area per the DeKalb County Comprehensive Plan, and is on the border of the more intense commercial redevelopment corridor (CRC) across Austin Drive to the east. As such, the proposed RSM zoning is compatible with the underlying designation and is therefore aligned with the comprehensive plan. Per the DeKalb County Unified Development Ordinance, the intent of the Suburban Character Area is to recognize those areas of the county that have developed in traditional suburban land use patterns while encouraging new development to have increased connectivity and accessibility. Future development should provide better pedestrian and community connectivity and be designed in a way that preserves and enhances existing greenspace. The proposal meets the purpose and intent of the district per the DeKalb County UDO.

The immediate area is characterized by different types of single-family development, including townhomes, detached homes, as well as diverse commercial and institutional uses across Austin Drive, such as DeKalb Prepraratory Academy and a self-storage facility. The proposed development represents

a middle ground between these uses, creating a reasonable transition in land use intensity between the more intense CRC character area and the lower-intensity Suburban character area.

Constitutional Objections

The portions of the Code of Ordinances and Zoning Ordinance for DeKalb County (the "Zoning Ordinance") which classifies or conditions the Property into any more or less intensive zoning classification and/or zoning conditions other than as requested by the Applicant and property owner are unconstitutional, in that they would destroy the Applicant's and property owner's property rights without first paying fair, adequate and just compensation for such rights, in violation of Article I, Section I, Paragraph II of the Constitution of the State of Georgia of 1983, the Due Process Clause of the Fourteenth Amendment to the Constitution of the United States.

The application of the Zoning Ordinance which presently restricts the Property's use to the present zoning classification, uses, regulations, requirements, and conditions is unconstitutional, illegal, null and void, and constitutes a taking of the Applicant's and the property owner's property rights in violation of the Just Compensation Clause of the Fifth Amendment and the Due Process Clause of the Fourteenth Amendment to the Constitution of the United States, Article I, Section I, Paragraphs I and II of the Constitution of the State of Georgia of 1983, and in violation of the Equal Protection Clause of the Fourteenth Amendment to the Constitution of the United States by denying economic and viable use of the Property while not substantially advancing legitimate state interests.

The Property is presently suitable for RSM as proposed in the requested rezoning, as amended by the Applicant, and is not economically suitable for uses restricted under its present zoning and development classification, conditions, regulations, and restrictions due to its location, shape, size, surrounding development, and other factors. A denial of the requested rezoning and related variances would constitute an arbitrary and capricious act by DeKalb County and the Board of Commissioners without any rational basis therefore, constituting an abuse of discretion in violation of Article I, Section I, Paragraphs I and II of the Constitution of the State of Georgia of 1983 and the Due Process Clause of the Fourteenth Amendment. A refusal by DeKalb County and the Board of Commissioners to approve this requested rezoning, with only such additional conditions as agreed to by the Applicant and/or owner, so as to permit the only feasible economic use of the Property, would be unconstitutional between the Applicant, owner, and similarly situated property owners, in violation of Article I, Section I, Paragraph II of the Constitution of the State by discriminating of Georgia of 1983 and the Equal Protection Clause of the Fourteenth Amendment.

Conclusion

The applicant and owner respectfully request that the DeKalb County Board of Commissioners, Planning Commission and Planning Staff approve and support the Applicant's rezoning request to allow for the development of a new, single-family attached subdivision. The developer and their representatives welcome the opportunity to meet with all interested parties and representatives.

Sincerely,

Hayley Todd

Zoning Manager, Planners and Engineers Collaborative, Inc.



8/26/2024

Re: Letter of Intent - RSM Rezoning

1491, 1531, 1555 AUSTIN DRIVE PEC+ Project No. 23294.00B

Dear Community Development officials,

Please see below the responses to the Standards Governing the Exercise of the Zoning Power:

The following standards and factors are found to be relevant to the exercise of the county's zoning powers and shall govern the review of all proposed amendments to the official zoning map:

A. Whether the zoning proposal is in conformity with the policy and intent of the Comprehensive Plan:

This area is part of the "suburban" character area per the DeKalb County Comprehensive Plan, and is on the border of the more intense commercial redevelopment corridor (CRC) across Austin Drive to the east. As such, the proposed RSM zoning is compatible with the underlying designation and is therefore aligned with the comprehensive plan. Per the DeKalb County Unified Development Ordinance, the intent of the Suburban Character Area is to recognize those areas of the county that have developed in traditional suburban land use patterns while encouraging new development to have increased connectivity and accessibility. Future development should provide better pedestrian and community connectivity and be designed in a way that preserves and enhances existing greenspace. The proposal meets the purpose and intent of the district per the DeKalb County UDO.

B. Whether the zoning proposal will permit a use that is suitable in view of the use and development of adjacent and nearby properties:

The proposed rezoning will permit a use that is suitable in view of the use and development of adjacent and nearby properties. The proposal includes 62 single-family attached homes, which is a use compatible with the surrounding uses, including single family homes, townhomes, and commercial/institutional uses. Therefore, the proposed change would allow for a use that is suitable in view of the use and development of adjacent and nearby property.

C. Whether the property to be affected by the proposed rezoning has a reasonable economic use as currently zoned:

The proposal does not have a reasonable use as zoned. Due to the small size of this assemblage of parcels the subject property does not have a reasonable use under the R-75 designation. This site cannot be feasibly be used as large lot residential, and the best and highest use of it would be a townhome subdivision similar to others in the area. This proposal, however, would ensure that the natural area on the site remains intact to the extent possible, while still maintaining a reasonable economic use.

D. Whether the zoning proposal will adversely affect the existing use of usability of adjacent or nearby properties: The zoning proposal will not adversely affect the existing use or usability of adjacent or nearby properties. Most of the nearby properties are already developed. The proposed use includes significant open area around the exterior of the property, and will protect adjacent parcels from negative externalities associated with development and land disturbance. The proposed new use would be in harmony with the use and usability of existing properties.

E. Whether there are other existing or changing conditions affecting the use and development of the property which give supporting grounds for either approval or disapproval of the zoning proposal:

The site area is a prime redevelopment parcel in metro Atlanta. The County has tremendous pressures for growth, and this development is suitable in ensuring the goals of the comprehensive plan are met by steering that growth toward quality with an emphasis on good design.

- **F.** Whether the zoning proposal will adversely affect historic building, sites, districts, or archaeological resources: There are no historic sites or districts in proximity to the site. There are no archaeological resources present on the site.
- G. Whether the zoning proposal will result in a use which will or could cause excessive or burdensome use of existing streets, transportation facilities, utilities, or schools.

The proposed rezoning will not result in a use which will or could cause an excessive or burdensome use of existing streets, transportation facilities, utilities, or schools. The proposed project will attract a variety of buyers, and will not overwhelm existing utilities or facilities in any one particular way. Additionally, the suburban character area is designated as those areas of the county which can support new areas of growth due to the presence of existing utilities and capacity.

H. Whether the zoning proposal adversely impacts the environment or surrounding natural resources:

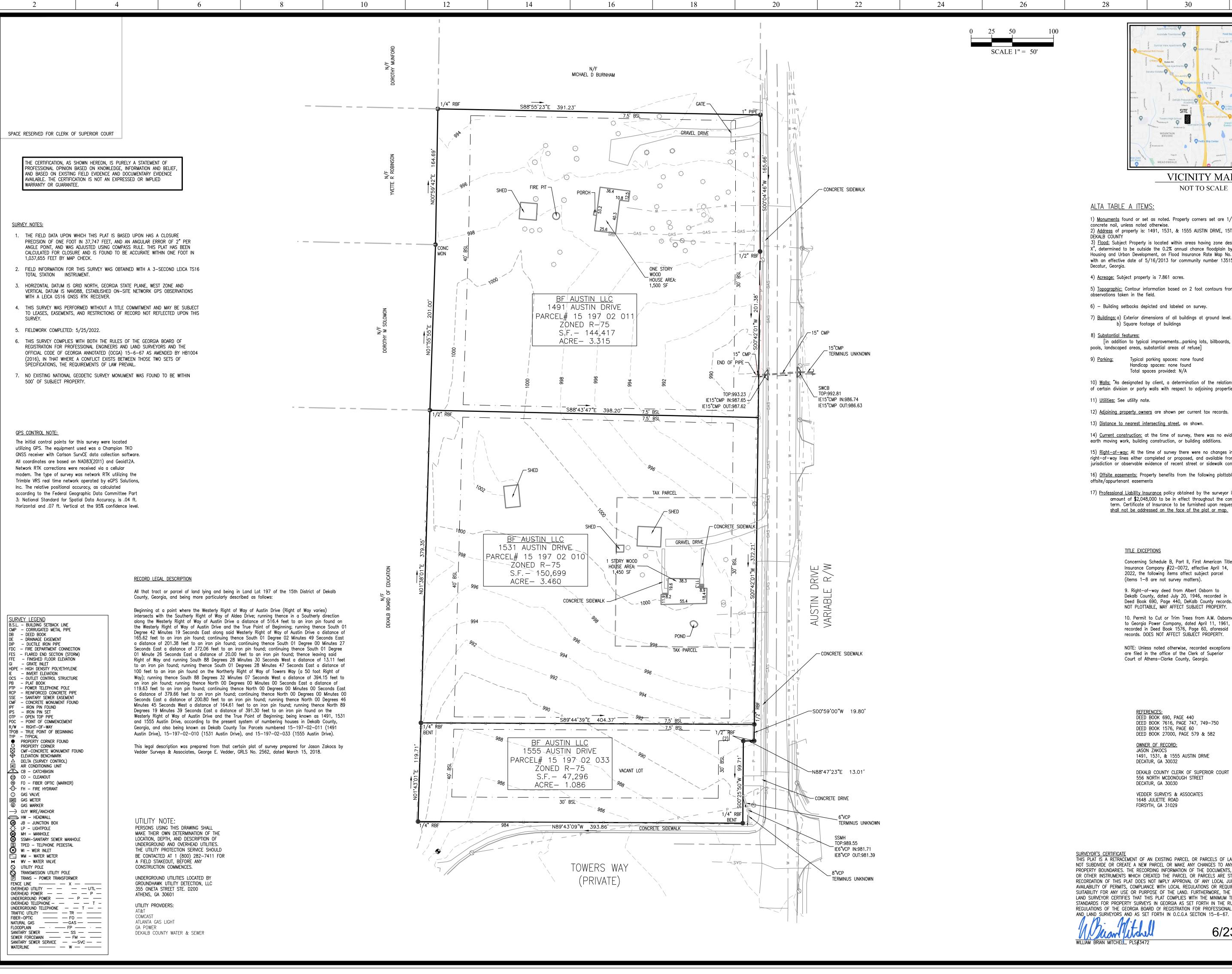
The zoning proposal earmarks over 25% of the site for open space. The proposal represents an effective balance for growth within the county/metro Atlanta with the need to conserve resources.

The applicant and owner respectfully request that the DeKalb County Board of Commissioners, Planning Commission and Planning Staff approve and support the Applicant's request to rezone the subject property from R-75 to RSM for the purposes of creating a new, high-quality, single-family detached development. The developer and their representatives welcome the opportunity to meet with all interested parties and representatives.

Sincerely,

Hayley Todd

Zoning Manager, Planners and Engineers Collaborative, Inc.





VICINITY MAP NOT TO SCALE

1) Monuments found or set as noted. Property corners set are 1/2 inch rebar or 2) Address of property is: 1491, 1531, & 1555 AUSTIN DRIVE, 15TH DISTRICT,

3) Flood: Subject Property is located within areas having zone designations of "ZONE X", determined to be outside the 0.2% annual chance floodplain by the Secretary of Housing and Urban Development, on Flood Insurance Rate Map No. 13089C0151J with an effective date of 5/16/2013 for community number 135159C, City Of

5) Topographic: Contour information based on 2 foot contours from GPS

6) — Building setbacks depicted and labeled on survey.

7) Buildings: a) Exterior dimensions of all buildings at ground level. b) Square footage of buildings

[in addition to typical improvements...parking lots, billboards, signs, swimming pools, landscaped areas, substantial areas of refuse]

9) <u>Parking:</u> Typical parking spaces: none found Handicap spaces: none found

10) Walls: "As designated by client, a determination of the relationship and location of certain division or party walls with respect to adjoining properties."

12) Adjoining property owners are shown per current tax records.

13) Distance to nearest intersecting street, as shown.

14) <u>Current construction:</u> at the time of survey, there was no evidence of current earth moving work, building construction, or building additions.

15) Right—of—way: At the time of survey there were no changes in street right-of-way lines either completed or proposed, and available from the controlling jurisdiction or observable evidence of recent street or sidewalk construction repairs.

16) Offsite easements: Property benefits from the following plottable

17) <u>Professional Liability Insurance</u> policy obtained by the surveyor in the minimum amount of \$2,048,000 to be in effect throughout the contract term. Certificate of Insurance to be furnished upon request, but this item

> Concerning Schedule B, Part II, First American Title Insurance Company #22-0072, effective April 14, 2022, the following items affect subject parcel

9. Right-of-way deed from Albert Osborn to Dekalb County, dated July 20, 1946, recorded in Deed Book 690, Page 440, DeKalb County records. NOT PLOTTABLE, MAY AFFECT SUBJECT PROPERTY.

10. Permit to Cut or Trim Trees from A.M. Osborne to Georgia Power Company, dated April 11, 1961,

NOTE: Unless noted otherwise, recorded exceptions are filed in the office of the Clerk of Superior Court of Athens-Clarke County, Georgia.

REFERENCES: DEED BOOK 690, PAGE 440 DEED BOOK 7616, PAGE 747, 749-750 DEED BOOK 1576, PAGE 60 DEED BOOK 27000, PAGE 579 & 582

JASON ZAKOCS 1491, 1531, & 1555 AUSTIN DRIVE DEKALB COUNTY CLERK OF SUPERIOR COURT

556 NORTH MCDONOUGH STREET

VEDDER SURVEYS & ASSOCIATES

SURVEYOR'S CERTIFICATE
THIS PLAT IS A RETRACEMENT OF AN EXISTING PARCEL OR PARCELS OF LAND AND DOES NOT SUBDIVIDE OR CREATE A NEW PARCEL OR MAKE ANY CHANGES TO ANY REAL PROPERTY BOUNDARIES. THE RECORDING INFORMATION OF THE DOCUMENTS, MAPS, PLATS, OR OTHER INSTRUMENTS WHICH CREATED THE PARCEL OR PARCELS ARE STATED HEREON. RECORDATION OF THIS PLAT DOES NOT IMPLY APPROVAL OF ANY LOCAL JURISDICTION, AVAILABILITY OF PERMITS, COMPLIANCE WITH LOCAL REGULATIONS OR REQUIREMENTS, OR SUITABILITY FOR ANY USE OR PURPOSE OF THE LAND. FURTHERMORE, THE UNDERSIGNED LAND SURVEYOR CERTIFIES THAT THIS PLAT COMPLIES WITH THE MINIMUM TECHNICAL STANDARDS FOR PROPERTY SURVEYS IN GEORGIA AS SET FORTH IN THE RULES AND REGULATIONS OF THE GEORGIA BOARD OF REGISTRATION FOR PROFESSIONAL ENGINEERS

6/23/22

Engineering CIVIL ENGINEERING - LANDSCAPE ARCHITECTURE

TRAFFIC ENGINEERING . SURVEYING ECONOMIC DEVELOPMENT

355 Oneta Street, Suite D100 Athens, GA 30601 P: (706) 310-0400 • F: (706) 310-0411 waengineering.com

LL DRAWINGS SHALL REMAIN THE PROPERTY OF W&A ENGIN THESE INSTRUMENTS OF SERVICE ARE TO BE USED SOLELY FOR THE SPECIFIC PROJECT. W&A ENGINEERING SHALL RETAIN ALL LEGAL

RIGHTS TO THE USE OF THE INSTRUMENTS OF SERVICE AND SHAL RETAIN FULL PROTECTION UNDER UNITED STATES COPYRIGHT

DATE: 06/23/2022

DRAFTED BY: RN

REVISIONS





220251 **ALTA/NSPS LAND** TITLE SURVEY

SHEET: 1 0F 1

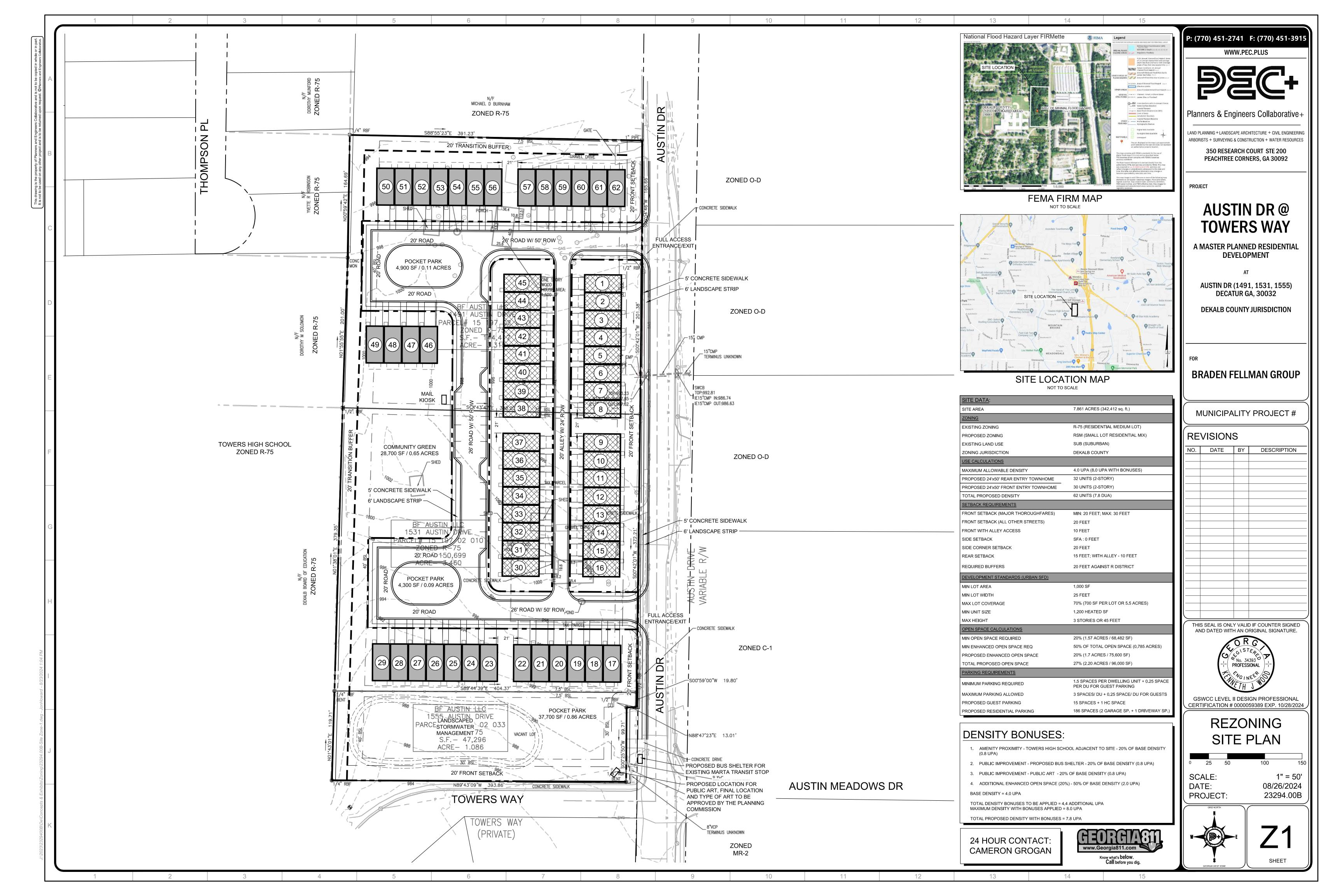
RECORD LEGAL DESCRIPTION


All that tract or parcel of land lying and being in Land Lot 197 of the 15th District of Dekalb County, Georgia, and being more particularly described as follows:

Beginning at a point where the Westerly Right of Way of Austin Drive (Right of Way varies) intersects with the Southerly Right of Way of Aldea Drive; running thence in a Southerly direction along the Westerly Right of Way of Austin Drive a distance of 516.4 feet to an iron pin found on the Westerly Right of Way of Austin Drive and the True Point of Beginning; running thence South 01 Degree 42 Minutes 19 Seconds East along said Westerly Right of Way of Austin Drive a distance of 165.62 feet to an iron pin found; continuing thence South 01 Degree 02 Minutes 49 Seconds East a distance of 201.38 feet to an iron pin found; continuing thence South 01 Degree 00 Minutes 27 Seconds East a distance of 372.06 feet to an iron pin found; continuing thence South 01 Degree 01 Minute 26 Seconds East a distance of 20.00 feet to an iron pin found; thence leaving said Right of Way and running South 88 Degrees 28 Minutes 30 Seconds West a distance of 13.11 feet to an iron pin found; running thence South 01 Degrees 28 Minutes 47 Seconds East a distance of 100 feet to an iron pin found on the Northerly Right of Way of Towers Way (a 50 foot Right of Way); running thence South 88 Degrees 32 Minutes 07 Seconds West a distance of 394.15 feet to an iron pin found; running thence North 00 Degrees 00 Minutes 00 Seconds East a distance of 119.63 feet to an iron pin found; continuing thence North 00 Degrees 00 Minutes 00 Seconds East a distance of 379.66 feet to an iron pin found, continuing thence North 00 Degrees 00 Minutes 00 Seconds East a distance of 200.80 feet to an iron pin found; running thence North 00 Degrees 46 Minutes 45 Seconds West a distance of 164.61 feet to an iron pin found; running thence North 89 Degrees 19 Minutes 39 Seconds East a distance of 391.30 feet to an iron pin found on the Westerly Right of Way of Austin Drive and the True Point of Beginning; being known as 1491, 1531 and 1555 Austin Drive, according to the present system of numbering houses in Dekalb County, Georgia, and also being known as Dekalb County Tax Parcels numbered 15-197-02-011 (1491 Austin Drive), 15-197-02-010 (1531 Austin Drive), and 15-197-02-033 (1555 Austin Drive).


This legal description was prepared from that certain plat of survey prepared for Jason Zakocs by Vedder Surveys & Associates, George E. Vedder, GRLS No. 2562, dated March 15, 2018.

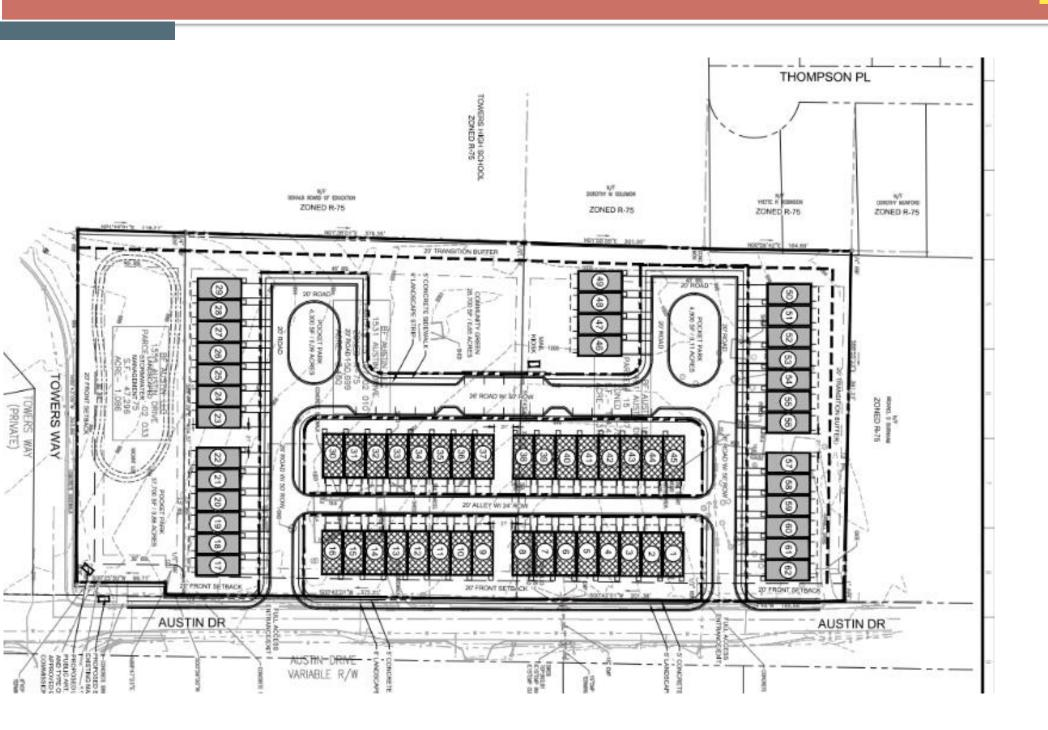




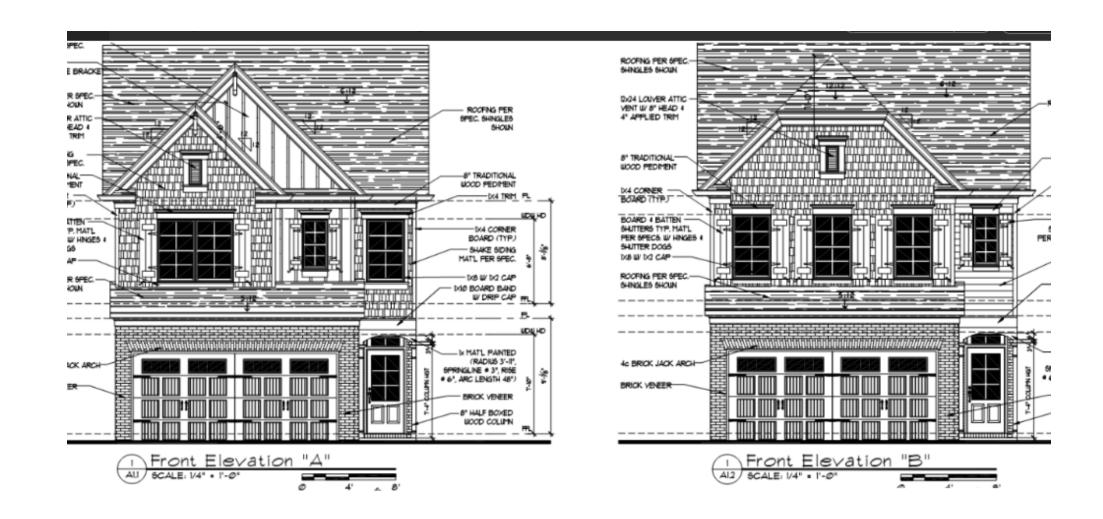


Site Photo

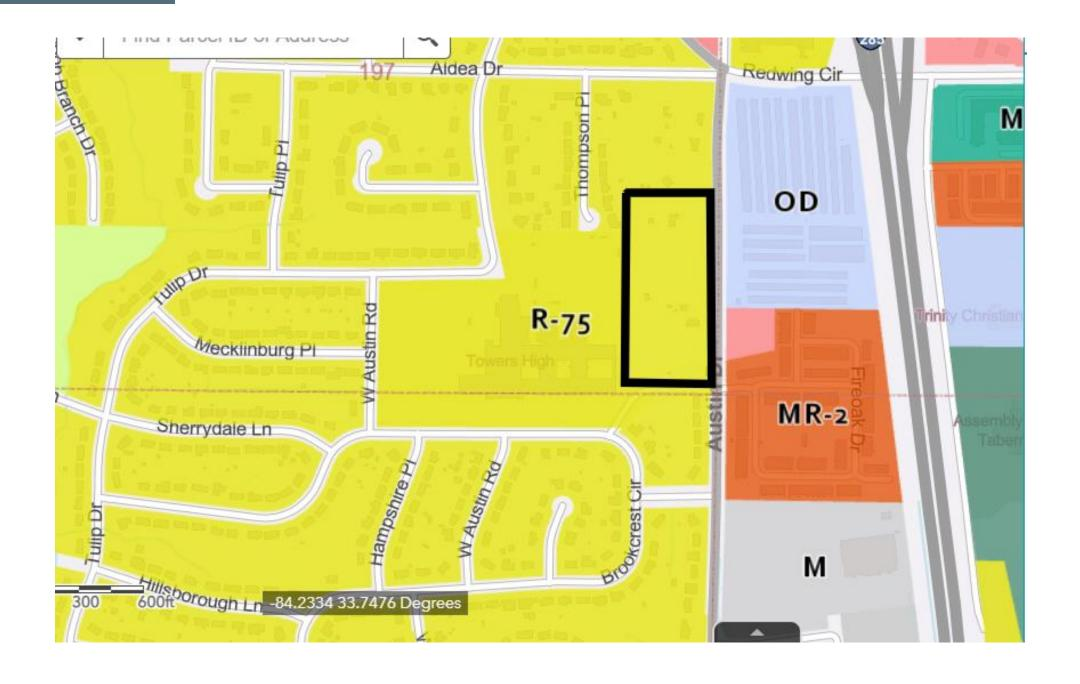




Proposed Rendering



ZONING MAP



FUTURE LAND USE MAP



Aerial Photo

